
# WELCOME

**Chester County Trails Master Plan** 

**Public Meeting #1** 

March 14, 2023





## What area do you live in?

- □ Coatesville Area□ Paoli/Malvern Area□ Phoenixville Area
- ☐ Downingtown/Exton Area ☐ West Chester Area
- □ Kennett Area
  □ Other area in Chester County
- Oxford Area
  Outside Chester County

## What's your favorite trail in Chester County?

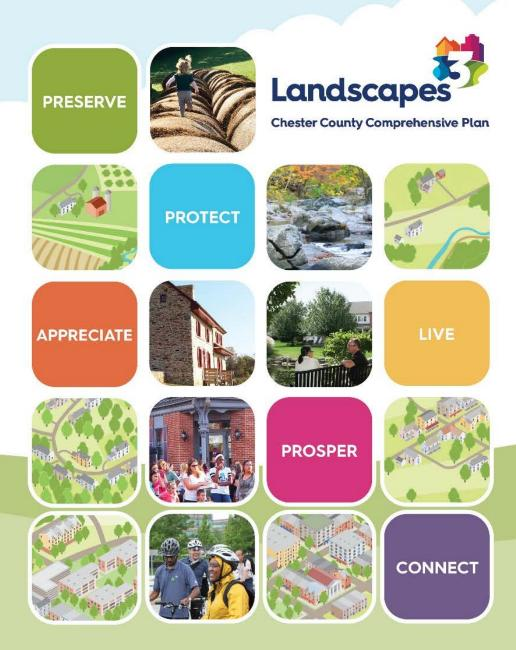
- Chester Valley Trail
- East Branch Brandywine Trail
- Horse-Shoe Trail
- Schuylkill River Trail
- Struble Trail

- Uwchlan Trail
- A state, county, or local park trail
- A preserve or conservancy trail
- Other



# **Chester County Comprehensive Plan**

**Adopted December 2018** 



## The Vision

#### In 2045...


Chester County abounds with healthy natural areas, robust farms, cherished historic sites, diverse housing, thriving businesses, quality education, accessible transportation, and vibrant communities for all.



Landscap








How We








How We



How We







How We

## CONNECT

## Goal

Advance efficient, reliable, and innovative transportation, utility, and communications infrastructure systems that responsibly serve thriving and growing communities.

### How We CONNECT

## Objectives

#### **OBJECTIVE C**

Provide universally accessible sidewalks, trails, and public transit connections to create a continuous active transportation network, and develop multi-use trails to interconnect all communities



## **Active Transportation**









## **Active Transportation Benefits**







Recreation















## Trail

A linear, off-road facility with a permanent alignment that is open to the general public and is designed, constructed, and maintained for use of a variety of non-motorized forms of travel









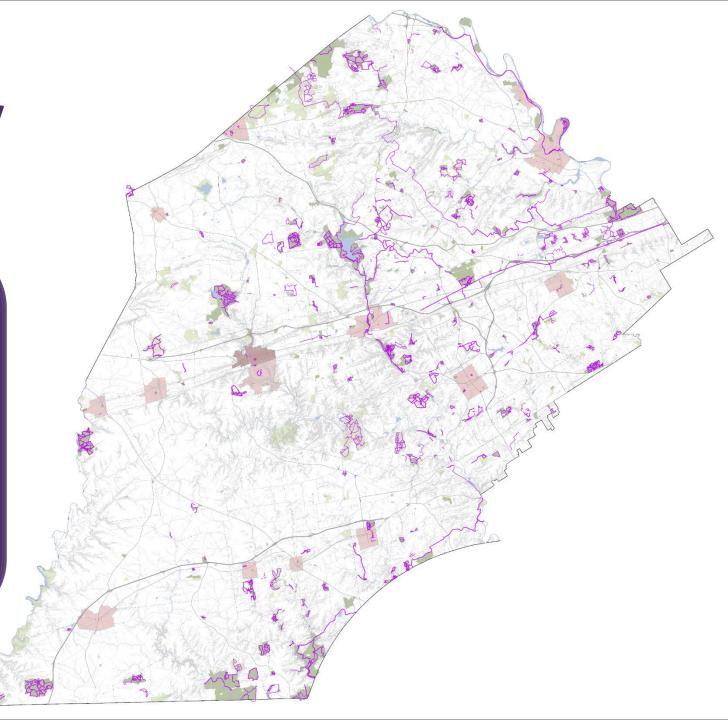


**Trails in Chester County** 




# How We **CONNECT**OBJECTIVE C

Provide universally accessible sidewalks, trails, and public transit connections to create a continuous active transportation network within designated growth areas, and develop multi-use trails to interconnect all communities.



### Multi-use (Shared-use) Trail

A facility that is physically separated from the roadway and typically accommodates bi-directional travel by both bicyclists and pedestrians. They typically have an improved surface (asphalt, concrete, compacted aggregate, etc.) and have a recommended width of 10 feet, although a minimum of 8 feet may be used where space is constrained or when located in environmentally sensitive areas.



## Multi-use (Shared-use) Trail

**User Type** Pedestrians, Bicyclists,

Other non-motorized users

Width 10'+ preferred,

8' minimum

**Grade** <5% longitudinal,

<2% cross-slope

Surface Improved, accessible

(Asphalt, Concrete,

Compacted Aggregate)

**Access** Public



## **Trail Design Standard**

	Multi-use		
User Type Pedestrians, Bicyclists, Other Non-motorized Users	Υ		
Width Min. 8'+	Υ		
<b>Grade</b> <5% longitudinal, <2% cross-slope	Υ		
Surface Improved, ADA-compliant	Y		
Access	V		

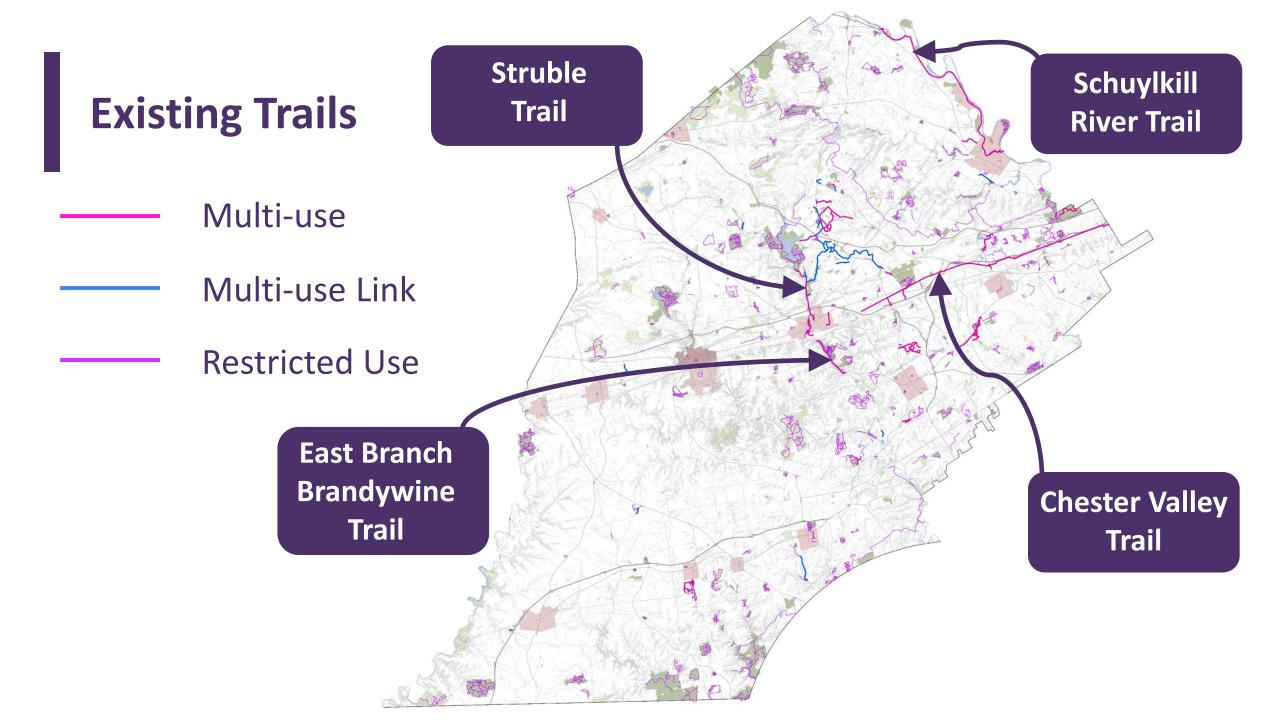
Public

## **Trail Design Standard**


	Multi-use		Restricted Use	
User Type Pedestrians, Bicyclists, Other Non-motorized Users	Υ		Y or N	
Width Min. 8'+	Υ		YorN	
<b>Grade</b> <5% longitudinal, <2% cross-slope	Υ	1:	YorN	
Surface Improved, ADA-compliant	Υ		YorN	
Access	Υ	9	YorN	

## **Trail Design Standard**

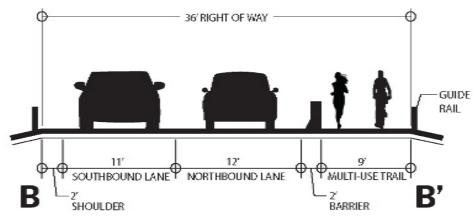
	Multi-use	Restricted Use	Multi-use Link
User Type Pedestrians, Bicyclists, Other Non-motorized Users	Υ	YorN	Y
Width Min. 8'+	Υ	YorN	≥ 6' but < 8'
<b>Grade</b> <5% longitudinal, <2% cross-slope	Υ	YorN	Υ
Surface Improved, ADA-compliant	Υ	YorN	Y
<b>Access</b> Public	Υ	YorN	Y

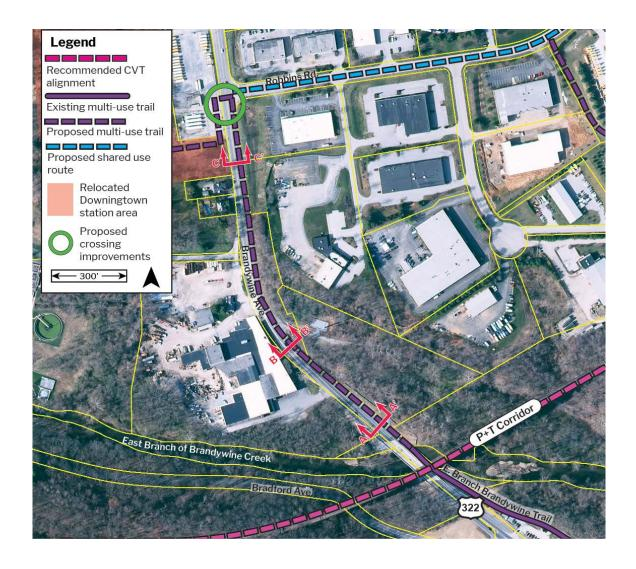


#### What is a Trails Master Plan?



#### Proposed





## Work Scope / Purpose

18 Months

8 Steering Committee
Meetings

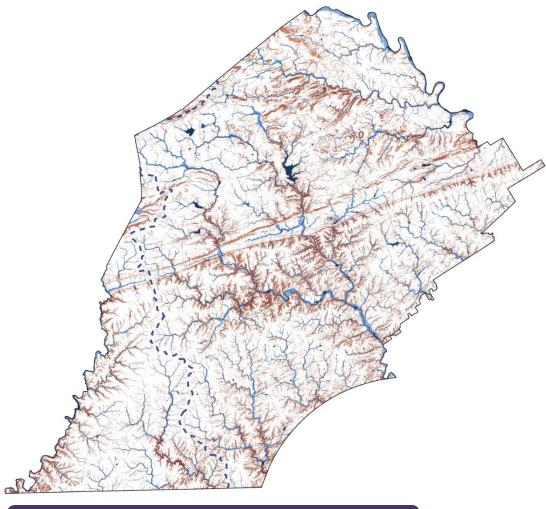
**3 Public Meetings** 

**Public Survey** 

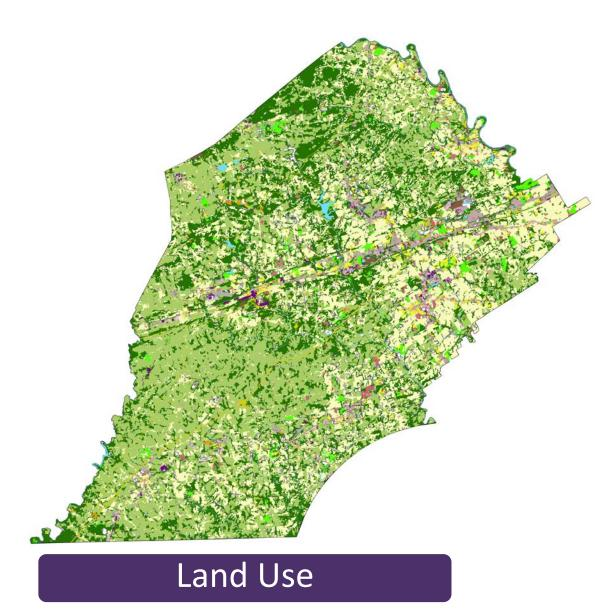
**Interviews** 

- Vision Development
- Physical Inventory and Assessment
- Trail Network Analysis + Alternatives Evaluation
- Trail Master Plan
- Legal and Financial Feasibility
- Recommendations: Trail Operation, Maintenance,
   Security, and Design Standards
- Public Participation
- Narrative Report Production / Final Products

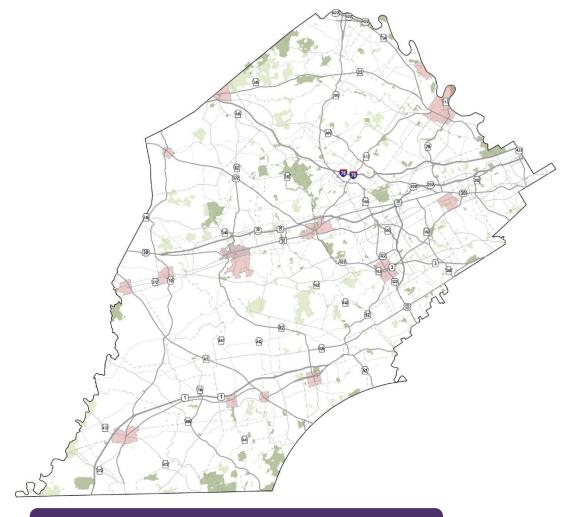
## **Existing Conditions**



Topography & Hydrology



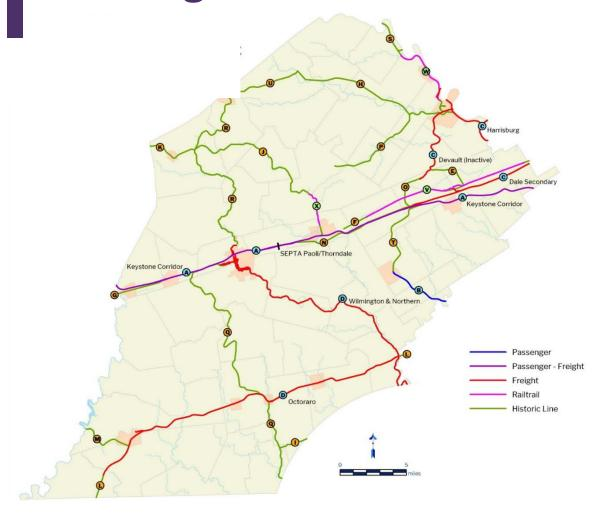
## **Existing Conditions**

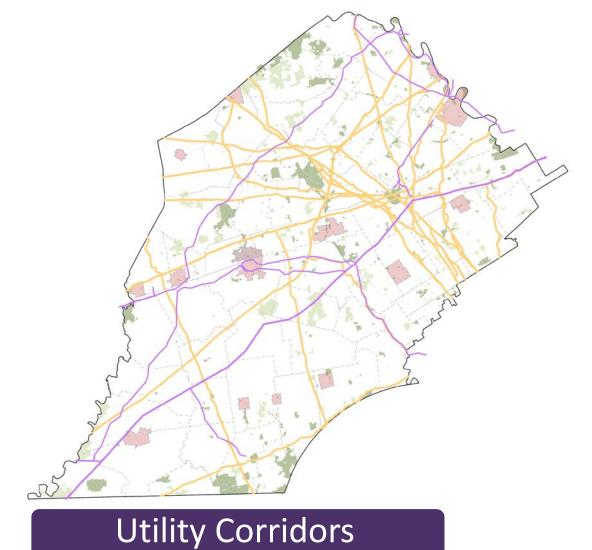


Road Network

**Public Transportation** 

## **Existing Conditions**





**Current & Historic Rail Corridors** 

## **Steering Committee Representation**

- Bicycle Coalition of Greater Philadelphia
- Chester County Facilities Department
- Chester County Parks & Preservation
- Chester County Health Department
- Brandywine Conservancy
- Brandywine Red Clay Alliance
- Delaware Valley Regional Planning Commission (DVRPC)
- East Bradford Township
- East Coventry Township
- East Whiteland Township
- Friends of the Chester Valley Trail
- Greater Valley Forge Transportation Management Association (GVFTMA)
- Horse-shoe Trail Conservancy
- Kennett Trails Alliance

- Natural Lands
- PennDOT District 6-0
- Penn Township
- Pennsylvania Department of Conservation and Natural Resources (PA DCNR)
- Phoenixville Borough
- Pottstown Area Regional Recreation Committee (PARRC)
- Schuylkill Highlands Conservation Landscape Initiative
- Schuylkill River Greenways
- Transportation Management Association of Chester County (TMACC)
- West Whiteland Township

#### Website



www.chescoplanning.org/transportation/TrailsMasterPlan.cfm

## **Open House**

**Station 1:**Develop
the Vision

**Station 2:**Go for the Goal

**Station 3:** Survey

also online!

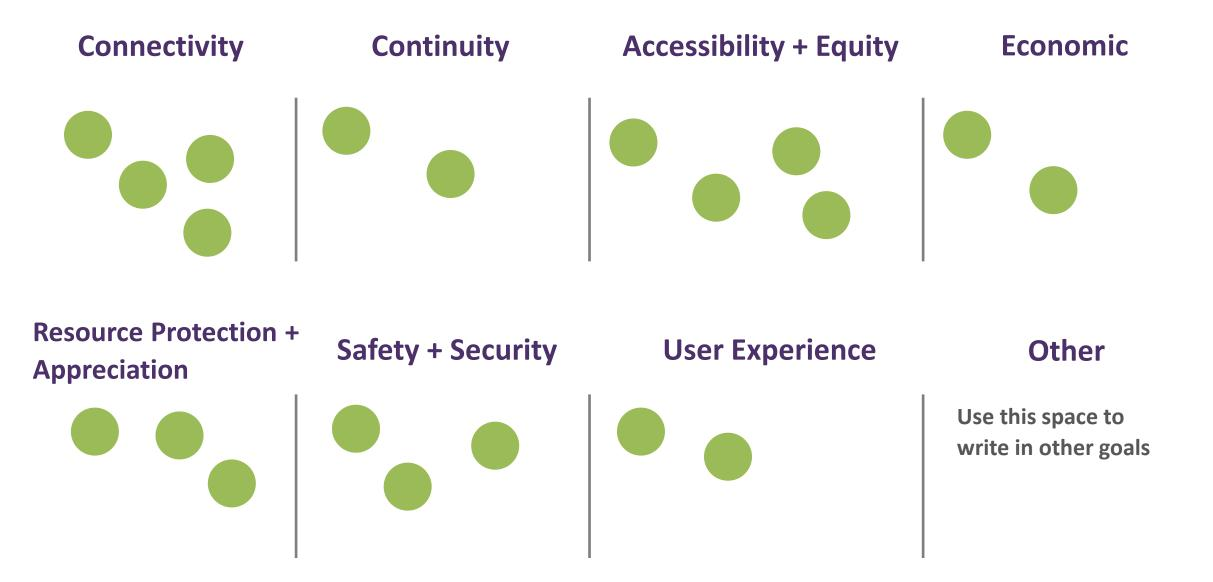
Online:
Crowdsource
Map

### **Station 1:** Develop the Vision Mad Lib

#### **Prompt:**

It was a beautiful <u>(season)</u> day, my favorite season to be outside on a trail in Chester County. I decided to go to <u>(name of your favorite trail in Chester County)</u> to <u>(favorite trail activity)</u>. This is my favorite trail because <u>(reason why trail is your favorite)</u>. I <u>(typical method of transportation)</u> and ran into my friend <u>(name)</u> who was out for a walk. We started talking about trails and what we'd like to see in the future for Chester County's multi-use trail network. In <u>(#)</u> years, I'd like to see Chester County's multi-use trail network <u>(describe your future vision of Chester County's multi-use trails)</u> because <u>(reason why your future vision is important)</u>.

#### Station 2: Go for the Goal



#### **Station 3:** Survey

#### **Trail Usage**

A few times a year
Rarely
Never
uring a typical visit?
Over 2 hours
I don't use trails in Chester County
_

#### also online!

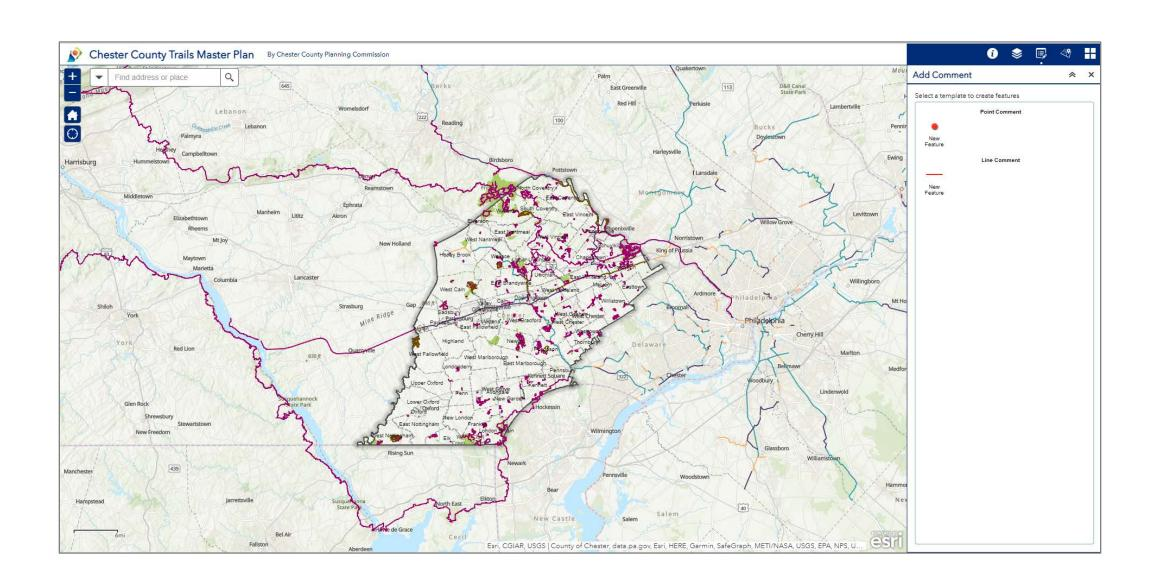
(English)



(en español)



#### **Online:** Crowdsource Map



# Thank you!

# Chester County Trails Master Plan

**Public Meeting #1** 

March 14, 2023



## Stephen Buck, RLA Trails Planner

sebuck@chesco.org

#### Learn more:

www.chescoplanning.org/ transportation/TrailsMasterPlan.cfm

#### Survey

(English)



#### **Encuesta**

(en español)



# Thank you!

**Chester County Trails Master Plan** 

**Public Meeting #1** 

March 14, 2023



