





Vision
Partnership
Program









Public Outreach



Transportation Options



This indicate Figors

The first part of the firs



Preservation Efforts



Commercial Landscapes Series





Mission Statement

To provide future growth and preservation plans to citizens, so that they can enjoy a Chester County that is historic, green, mobile and prosperous.

Vision

To bring a balance between managed growth and preservation in the county. This will be accomplished through carrying out the recommendations of Landscapes2, the county comprehensive policy plan.

Initiatives

The county championed three major initiatives to balance the vision of managing growth and preservation, while maintaining the quality of life and sense of place enjoyed by residents.

Build working partnerships

The county will join with municipal governments and stakeholders to develop productive partnerships that champion specific actions to achieve the vision of Landscapes.

Create sustainable communities

The county will work with the state, municipal governments, and other partners to build and enhance sustainable communities within designated growth areas.

Keep Chester County green

The county will advocate for a green future.

Table of Contents

5 Who we are

6 What we've accomplished

14 Where we are headed



Chairman's message

The Chester County Planning Commission is pleased to submit this annual report for the calendar year 2017. This past year's work at the Planning Commission

continues to reflect its mission—to provide future growth and preservation plans to citizens, so that they can enjoy a Chester County that is historic, green, mobile and prosperous.

Work on Landscapes 3 continued throughout 2017, with virtually every member of the staff involved in some aspect. A public outreach program was established, encouraging the public to provide us with input through a survey, a photo contest, participation in local events, and a public meeting. I applaud the residents of the county for their extensive participation! The Planning Commission held seven topicspecific stakeholders meetings to discuss issues facing the county and ways to address these issues, and began holding Steering Committee meetings to start to develop a draft vision, goals, objectives and maps for Landscapes 3. Plan issues were presented to various partners such as CCATO, municipal managers, municipal consultants and DVRPC to obtain their input on the future of the county. There is still more work to be done, so we encourage all residents, stakeholders, and officials to stay involved in the process, which we hope to wrap up in late 2018.

The Planning Commission continued to work hard to enhance transportation alternatives and improve the overall transportation network. In 2017, a significant amount of time was spent on the future expansion of the county's trail network. The Planning Commission completed the Chester Valley Trail Extension to Downingtown study, began work on the Chester Valley Trail West study, completed the Mill Trail Study in the Coatesville region, and an East-West pedestrian/bicycle plan for connecting Hibernia Park with the Struble Trail. The Planning Commission developed four walking routes in three urban centers as part of the WalkWorks program. In addition to the work on the trail system, we celebrated the rapid construction of a new bridge carrying PA 926 over the Brandywine Creek in Pocopson. This was a significant and much needed improvement in this area of the county.

An aspect of the county that sometimes is overlooked by many, but is an important part of our mission, is the protection of open space and agricultural land, as well as the preservation of our historic landscapes. In 2017, the Planning Commission coordinated town tours throughout the summer, with over 2,300 total participants. We also tracked open space preservation, which at the start of 2017, stood at 27% of the county and, throughout the year, there were a number of significant open space successes, such as the preservation of the Bryn-Coed Farm. This achievement is something that everyone in the county should be proud of, to think that over 1/4 of the county is protected open space.

Over the years, we have seen a tremendous amount of growth and significant investment in our Urban Centers. In 2017, the Planning Commission encouraged the revitalization of Urban Centers and underutilized suburban land, through smart growth. We completed an award-winning Commercial Landscapes Study that included policy guides for walkable, mixed-use revitalization of office parks, brownfield sites, train station areas, and retail commercial sites, supported an Urban Center forum focused on parking in the downtown areas, and provided technical support to Urban Centers through the VPP grant program. The Planning Commission coordinated meetings between municipalities and economic development advocates, and provided updates to the Urban Centers' lists of infrastructure projects.

We continue to work on improving communication with our partners and the public. The Planning Commission created a new website, which is full of information on a wide range of topics, and increased social media posts, articles, and news bulletins. We conducted additional outreach to the public and partners, including the creation of partner toolkits on various topics, and held two Planners' Forums. Doing this has made us even more aware of what is important to the county residents and stakeholders, which in turn, will help us plan for the future of the county.

We are looking forward to a prosperous 2018 and will need your help to continue making Chester County the best place to live, work, and play. Please go to www.chescoplanning.org to see the latest information the Chester County Planning Commission has to offer.

Matthew Hammond, PE Chairman

Who we are

Planning Commission

The Chester County Planning Commission is a nine-member advisory board appointed by the Board of County Commissioners.

Standing from left: Matthew Hammond, P.E., Chair; Kevin C. Kerr; Douglas A. Fasick, DC, Vice-Chair; Daniel DiMucci, RLA and Michael Heaberg. Sitting from left: E. Martin Shane; Molly Morrison; Judy L. DiFilippo; and Joseph T. Tarantino.



Staff

■ Administration Services

Brian O'Leary, AICP, Executive Director David D. Ward, AICP, Assistant Director Beth A. Cunliffe, Office & Communications Manager

Suzanne Wozniak, Administrative Coordinator

Marie Celii, Information Specialist

■ Infrastructure & Plan Review

Carol J. Stauffer, AICP, Division Director Glenn Bentley, Plan Reviewer Wes Bruckno, AICP, Plan Reviewer Paul Farkas, Plan Reviewer Jenn Kolvereid, Land Development Analyst Carolyn Conwell, AICP, Environmental Planner Jake Michael, AICP, Demographer

■ Technical Services

Thomas P. West, Division Director*
Paul Fritz, RLA, AICP, Division Director
Gene Huller, Technical Services Supervisor
Steven Cummings, Technical Services
Specialist*

Doug Meneely, GIS Specialist Colin Murtoff, GIS Planner Carolyn Oakley, Communications Supervisor

Albert Park, Design Specialist Danielle Lynch, Technical Services Specialist

Diana Zak, Graphics Supervisor Christopher Bittle, Graphics Specialist Polly Chalfant, Graphics Specialist Elizabeth Kolb, Graphics Specialist **

■ Transportation and Information Services

Brian Styche, RLA, AICP, Division Director William Deguffroy, AICP, Transportation Planner*

Rachael Griffith, RLA, *Transportation Planner*

Heather Martin, *Transportation Planner*Justin Smiley, AICP, *Urban Planner**
Patti Strauber, *Administrative Support*

■ Planning Services

Susan Elks, AICP, Division Director
Kaitlin Feiler, Community Planner
Mark Gallant, Community Planner
Jaime Jilozian, AICP, Community Planner
Karen Marshall, Heritage Preservation
Coordinator
Kevin Myers, Community Planner
Sean O'Neill, AICP, Community Planner*
Chris Patriarca, AICP, Community Planner
Jeannine Speirs, Community Planner
Nancy Shields, Administrative Support

* Resigned * * Retired

Budget

Expenditures	2015	2016	2017
Personnel Services	\$2,859,317	\$2,848,948	\$2,887,173
Materials & Services	\$144,033	\$179,279	\$226,035
Contributions, Grants, Subsidies	\$132,548	\$179,859	\$179,859
TOTAL	\$3,135,897	\$3,208,086	\$3,293,067

Revenues	2015	2016	2017
Federal	\$287,754	\$302,357	\$295,350
State	\$64,000	\$ 23,500	\$20,984
Local	\$22,390	\$ 35,117	\$27,134
Subdivision/Land Review Fees	\$174,557	\$ 204,714	\$204,473
Misc.	\$2,254	\$ 524	\$913
TOTAL	\$550,955	\$566,212	\$548,854

What we have accomplished

The 2017 work program was dominated by the development of the county's new comprehensive plan, Landscapes3, with virtually every person in the department involved in some aspect of the plan update.







Public outreach– Encouraged the public to provide input, which yielded:

- Nearly 6,000 responses to a survey
- · 250 submissions to a photo contest
- · 50 attendees at our public meeting
- Attendance at 26 local events

Presentations – Presented planning issues to various partners, including the Chester County Association of Township Officials, municipal managers, municipal solicitors, municipal engineers, schools, and the Delaware Valley Regional Planning Commission.

Video series – Prepared a four part video series that highlights the role of planning in the county.

Stakeholder input– Held seven topic-specific stakeholder meetings, bringing together partners to discuss issues and potential solutions to issues facing the county.

Steering committee guidance– Held steering committee meetings where members developed a draft vision, goals, objectives, and landscapes map for the plan.



Landscapes3 timeline

Phase 1 Understanding the issues

Collect background information on issues and trends

Topical surveys

Public photo contest

Stakeholder meetings

2016/2017

Phase 2

Constructing the vision

Develop the plan

Develop and refine the vision for Landscapes3

> Prepare a revised Livable Landscapes map

> > Collect public comments on draft material

Hold a public hearing by the Board of County Commissioners prior to adoption

Form a steering committee to guide this phase, including regional meetings

Perform public opinion survey

2017/2018

Phase 3 Implementing the plan

Implement the recommendations

Identify programs, grants, and actions by the county and partners

Track implementation efforts annually

2019

Providing more transportation alternatives



The Planning
Commission promotes
transportation
alternatives and
improvements to the
overall transportation
network.

Partnering with municipalities-

Working with our municipalities, the county updated the Transportation Improvement Inventory of all major projects within the county.

Connecting Coatesville– The Mill Trail study in the Coatesville region and an East-West Bicycle and Pedestrian Facilities Plan will connect the city with Hibernia Park and the Struble Trail.

Promoting walkability – Developed four walking routes in three urban centers as part of the WalkWorks program. These routes are designed to make walking enjoyable and interesting, with the hope that additional walking will improve residents' health.



Improving traffic congestion-

Coordinated the installation of a fourth roundabout in the county at the convergence of Strasburg and Romansville roads in West Bradford.

Expanding trail opportunities-

- Chester Valley Trail Extension to Downingtown study proposes using the inactive Philadelphia and Thorndale rail right-of-way for this trail extension.
- Chester Valley Trail West study will determine the remainder of the alignment in Chester County to connect with the Enola Low Grade Trail in Atglen.
- Schuykill River Trail
 – Moved forward
 on acquiring right-of-way for the
 Schuylkill River Trail between
 Parker Ford and Pottstown.

Improving rail access– Started reconstruction of the Exton and Paoli regional rail stations.

Upgrading bridges– Celebrated the rapid construction of a new bridge carrying Route 926 over the Brandywine Creek in Pocopson.

Partnering to secure transportation grants– The Planning Commission partnered with municipalities to successfully advance alternative transportation through grants totaling \$19,305,000.



Local municipalities are on the front line of implementing smart growth, which focuses on walkable development in growth areas while preserving rural and agricultural areas.

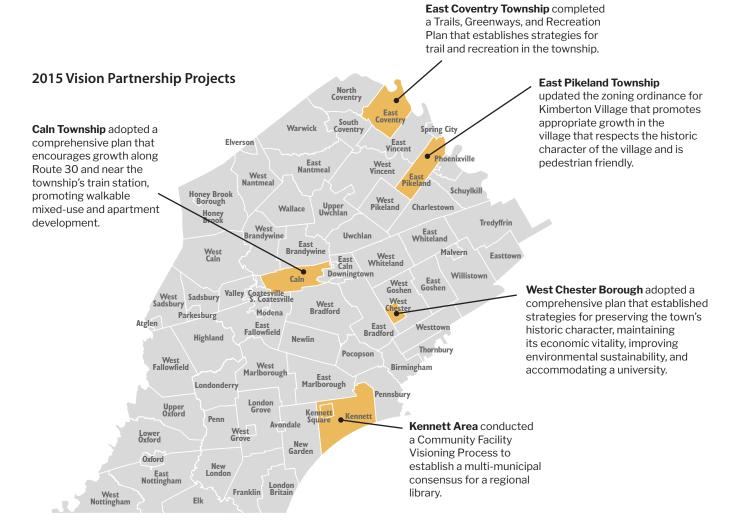
Helping municipalities implement smart growth

The Vision Partnership Program

The Vision Partnership Program (VPP) provides financial and technical support to municipalities seeking to update their planning programs to achieve improved consistency with Landscapes2. Approximately \$275,000 was awarded under the VPP grant program to ten projects in 2017, leveraging \$166,000 in local funds. Since inception, the county has awarded \$6,950,000, leveraging \$3,180,000 in local funding.

Successful projects

Many county municipalities are currently working on comprehensive plans, zoning ordinances, and other planning tools for smart growth. Here are a few completed VPP projects from 2017 and how they implemented Landscapes2:





A key part of Landscapes success is preservation of resources that we cherish.



Promoting our legacy– The 2017 Town Tours and Village Walks series focused on the American Revolution's Campaign of 1777's 240th Anniversary. Nearly 2,400 participants made 2017 one of the top three in attendance for this annual series.

Celebrating the Brandywine
Battlefield – Plans to implement
preservation of Brandywine
Battlefield National Historic
Landmark continue to be developed
in cooperation with the National Park
Service.

Protecting open space— Over 27 percent of the county was protected open space at the start of 2017, totaling 131,570 acres. During the year, there were a number of significant open space successes, including the preservation of Bryn Coed Farms.





Exploring commercial

reinvestment- Completed an award-winning Commercial Landscapes planning series that included policy guides for walkable, mixed-use revitalization of office parks, brownfield sites, train station areas, and retail commercial sites.


Assisting our urban centers-

Provided technical support to urban centers through the VPP, coordination of meetings between municipalities and economic development advocates, and updates to the urban centers' lists of infrastructure projects.

Supported an Urban Centers Forum-

Held a forum that focused on parking in downtown areas.





Smart growth involves revitalization of urban and suburban areas.

Reviewing plans for consistency with Landscapes and smart growth principles



The Planning Commission provides reviews of all subdivision and land development proposals in the county.

Residential proposals - Residential unit applications dropped slightly, falling from approximately 3,400 units in 2016 to 3,100 in 2017.

Ordinance reviews - Municipal ordinance reviews were the highest since 2007, generated in part by updates to floodplain regulations.

Housing mix- As with the prior year, townhouse and apartment units significantly outpaced proposed single-family detached units. Apartment units remained the largest housing type proposed in 2017, although down in numbers since 2016 (1,449 units vs. 2,231 units).

Sketch plan service- We provided four informal sketch plan reviews and began providing redesigns of sites to enhance projects and preserve important site elements. **Development pattern-** Much of the

proposed development remained in core employment and development areas, including Phoenixville, Great Valley, Exton, West Chester, Downingtown, and Kennett. Non-residential proposals-

Ordinances reviewed 2015, 2016 and 2017	2015	2016	2017
Zoning	147	109	158
SLDO	17	32	18
Comp Plans	16	4	6
Official Maps	3	3	2
Miscellaneous	7	15	24
Total	190	163	208

Non-residential square footage applications returned to its 2015 level, dropping from about 3.1 million square feet in 2016 to 2.7 million square feet in 2017.

Comparison of proposed residential lots/units 2015, 2016 and 2017						
Year	Single Family	Twin	Townhouse	Apartment	Mobile Home	TOTAL
2015	257	19	844	1,150	0	2,270
2016	377	72	677	2,231	0	3,357
2017	661	166	809	1,449	19	3,104

Communicating our information and data is critical in planning the county's future.

A new website– A key initiative for improved communication included a new website, chescoplanning.org, which is full of detailed information on a wide range of topics.

Social media presence– The Planning Commission communicated through a strong social media campaign, using Facebook, LinkedIn, Twitter and Flickr.

Partner information packets-

Partners were informed about projects and initiatives through a series of communication tools, including partner information packets.



Gearing up for the 2020 Census-

County staff worked with local municipalities and the U.S. Census Bureau to prepare for the 2020 Census.

On-line filing of Act 247 applications – To streamline the subdivision and land development review process, the county launched an on-line portal for electronic submission of applications.

Informing the public on pipelines-

The county maintained the Pipeline Information Center that provides up-to-date information on pipeline projects and contact information. This is one of the most popular pages on our website.

Tracking housing – The Planning Commission analyzed housing prices and construction.



Where we are headed

The Planning
Commission will
focus on completing
Landscapes 3 in 2018.

Core tasks for 2018:


Landscapes3 – With guidance from the Steering Committee, Landscapes3 will be drafted and circulated for public review and comment, including specific recommendations for implementing the goals.

Chester Valley Trail West- The project will recommend an alignment for extending the trail west from Downingtown to Coatesville, Parkesburg, and Atglen.

Expanding planning resources– The Planning Commission will perform an update and expansion of our online planning eTools library.

Phoenixville Region Multimodal Transportation Plan- This project will address the limitations of current walking, biking, and transit conditions in the Phoenixville region.

Develop a housing strategy- The Planning Commission will prepare a housing diversity guide.



Vision Partnership Program (VPP)-

The Planning Commission will hold two rounds of the VPP grant. This program will provide technical and financial assistance to municipalities interested in advancing their planning programs.





Director's message

The past year was an incredibly busy one for both the Chester County Planning Commission and planning activity in the county as a whole. During 2017, the Planning Commission worked on Landscapes3, helped municipal partners, tackled key transportation projects, and broadened our outreach to partners and the general public.

Around the county, open space preservation picked up. Two significant successes were the Bryn-Coed property in the northern end of the county and the Strawbridge property in the south. Development activity has also increased, and many older projects that were delayed after the Great Recession have started again.

The question for the Planning Commission always comes down to: how do we, working together with many partners, keep what we cherish most about the county—the open vistas, historic properties, stream valleys, walkable downtowns, and beautiful countryside—while also accommodating significant new growth? There's no easy answer, but we feel it can be done best through smart growth and good planning.

Landscapes 3, which will be the county's next comprehensive plan, is the primary tool we have for addressing this need to balance growth and preservation. In 2018, the steering committee for Landscapes 3 will be developing implementable recommendations for achieving the plan's goals on how we preserve, protect, appreciate, live, prosper, and connect. During the year, there will be significant public and municipal opportunities to give input, and we hope to have the plan adopted by the end of the year.

In addition to Landscapes3, we'll be doing a lot of other work in 2018 to support good planning, including continued Vision Partnership Program grants, a Phoenixville area multimodal study, a study of extending the Chester Valley trail to Atglen, continued analysis of the Brandywine Battlefield, housing analyses and guidance, urban centers assistance, and updates to our online tools.

2018 is going to be an exciting year for planning in the county. I encourage you to get involved!

Brian O'Leary
Executive Director





601 Westtown Road • Suite 270 P.O. Box 2747 West Chester, PA 19380-0990

Phone 610-344-6285

Email

ccplanning@chesco.org

Web

www.chescoplanning.org www.chesco.org/planning

Facebook

www.facebook.com/ccplanning

Flickr (photography) www.flickr.com/ccpcphotography

Instagram

www.instagram.com/chescoplanning

LinkedIn

www.linkedin.com/company/chester-countyplanning-commission

Twitter

www.twitter.com/chescoplanning



A report to the Board of County Commissioners

Michelle Kichline Kathi Cozzone Terence Farrell